

### Secluded relaxation

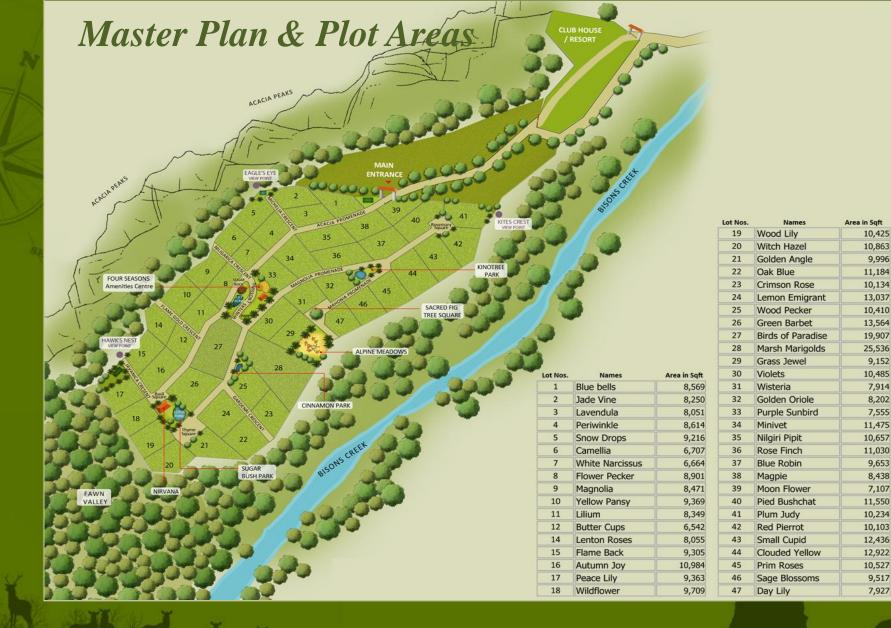
Nestled amidst the blue mountains of Nilgiris and sweeping lush green landscapes, Latitude 11 N will inspire you to build your home in the hills.

Seated on cascading hills and spread over 20 Acres of pure bliss, Latitude 11 N offers you a breathtaking view and a chance to be one with nature.

Latitude 11 N is designed for the environmentally conscious who respect nature and believe in sustainable development

Thoughtfully designed to retain the original topographic characteristics while providing you with all creature comforts





# Unique features

Secluded amidst a Cliff face, a Creek and Reserve Forest for maximum privacy

More then 95% Green cover with Panoramic views from every Plot

Elevated Viewing Points at Vantage Location

Plots cascading along the natural terrain for unobstructed views

Each Plot is carefully carved out to provide utmost privacy



## Infrastructure

Environment friendly Stone soled / Cobbled internal Roads

Contour Trenched Strom Water drains

Solar / Battery powered LED Pavement & Common Area Lightings

3 Independent Water sources for the Campus

Water / Electricity / Telephone points for each Plot

Fully secured perimeter fencing with single Access point for maximum security

24/7 manned Access Gate & First Aid Room



#### Amenities

Aesthetically designed Common Areas covering more then 30% of the Campus

Tastefully landscaped Rock Garden, Water Bodies, Children's Park & Herbal Patches


Amphitheater / BBQ Pits with Gazebo's & elevated viewing points for community gettogethers

Walking Tracks and an Outdoor Gym

Cantilevered, elevated Yoga / Meditation Platform with breathtaking views

Spiritual space designed around a 100 year old Sacred Fig Tree

Access to the Wild Meridian – a high end Resort









#### General Data

Name : Latitude 11 N

Location : Sholur; Ooty, Nilgiris

Property Size : 20 acres

Coordinates : Latitude – 11° 48' N: Longitude- 76° 65' E

Altitude : 1750 M

Average Temp (Summer / Winter) : 10 to 24 C / 5 to 15 C

Humidity : 98% (Average)

Wind Speeds : 50to 20 km/hour

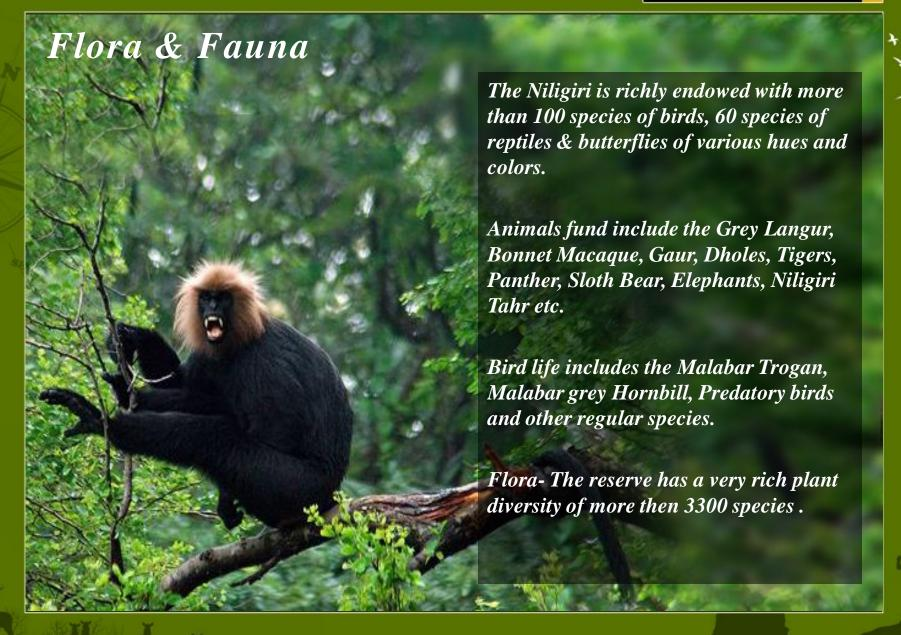
Rainfall : 116 cms/year

Distance / Time from Ooty Town : 17 Km / 25 Min

Distance / Time from Mysore Airport : 120 Km / 3 Hours

Distance / Time from Coimbatore Airport : 110 Km / 3 Hours

Distance / Time from Bangalore : 260 km / 6 Hours



## Legal aspects

Good and marketable title.

Located outside Elephant Corridors / TNPPF Act or Project Tiger notified zones.

Freehold land located outside the jurisdictional limits of Ootacamund & Coonoor municipalities Master Development Plans and therefore not classified as Agricultural or Non Agricultural Land.

The land can be sub-divided and conveyed as Patta Land to any Party or Parties for any purpose whatsoever without any prior approvals.

The Laws in Tamilnadu do not place any restrictions on Individuals / Firms / Companies, Other than Foreigner Nationals / Foreign Firms & Companies, from purchasing agricultural land in Tamil Nadu and the purchaser need not be an Agriculturist.

## Approvals



Sites are within Panchayat Jurisdiction and building approvals can be obtained from:

- 1. The concerned Panchayats for Buildings not exceeding 2500 sq.ft
- 2. The AAA Committee at Ootacamund for buildings exceeding 2,500 sq ft, but not exceeding 3,000. sq ft.
- 3. From the Deputy Director of Tamilnadu and Country Planning, Coimbatore for buildings exceeding 3,000 sq ft.
- 4. Approved plans qualify for power supply from Tamil Nadu electricity Board and Drinking water from the local Panchayat

#### Current Status

Land acquisition - Completed

Survey, Geo & Hydero investigations - Completed

Concept Design, Masterplan - Completed

TNEB connections to the property - Completed

BSNL Lines to the property - Completed

Centralized Water for the Residential Enclave - Completed

65% of the internal Roads - Under progress







# Why invest in Lattitude 11N

Unique location in the lap of nature

Easily accessible yet secluded

World-class amenities at affordable prices

High appreciation potentials

Flexible Design & Build options

Absolutely clear titles

100% Transparent communication

Assistance with registration, mutations & building approvals



# Contact for further details & bookings



#### KALPAVRIKSHA

105, R&S Woodside, Hennur Road, Bangalore - 560 084

Tel: + 91 80 25435680

Mob: +91 89516 41080 / 98450 51509

E-mail: Info@latitude11n.com

Website: www.latitude11n.com

Disclaimer. The plans, specifications, images and other details herein are only indicative and the developer/owner reserve the right to change any or all of these in the interest of the development. This presentation material does not constitute an offer and/or contract of any type between the developer/owner and the recipient. Any purchaser of this development shall be governed by the terms and conditions of the agreement for sale entered into between parties and no details mentioned in this presentation material shall in any way govern such transaction.